







Laois

...Graiguecullen

LEO Catchment Profile (LCP)Key Data for Enterprise Strategy



Laois Local Enterprise Office

About this Report

Local Enterprise Office (LEO) provides advice, information and support to you in starting up or growing your business. With 31 dedicated teams across the Local Authority network in Ireland, Local Enterprise Offices offer you a wide range of experience, skills and services. The Local Enterprise Office is for people interested in starting up a new business or already in business including entrepreneurs, early stage promoters, start-ups and small business looking to expand.

The LEO socio-economic catchment profile presented within this report will provide enterprises, both new and existing, with key datasets that can form an integral part of a market analysis for a new business plan, assist in benchmarking sales figures with a database of potential customers or provide insight into a preferential location for an expansion plan. The profiles are based on the selected urban settlement (Ennis, Tuam, Naas etc) and then two larger spatial catchments representing a 30 minute and one hour drivetime to the settlement - this provides vital information on the scale of the potential customer market within close proximity of the settlement.

The definition of a potential customer or market will depend on your type of business. For example, if you are opening up a new domestic alarm company your market will be the number of houses within your local and regional catchment or if you are opening up a new children's clothing shop you will need to know the number of young people living within the area. The profile provides easy access to this type of information and illustrates the results in a clear and digestible format using key figures and graphics.

By using a combination of individual profiles, say Ennis (Clare) and Nenagh (Tipperary), it is also possible to use the datasets within each to assist in identifying the correct location for a new enterprise, business or service.

How do you use the profiles?

- Each profile provides detailed information and indicators on a series of themes such as demographics, industry, housing and transport. Browse through the profile to get a better understanding of your local and regional market. Use the map on the opposite page to visualise the extent of each catchment.
- The profile also comes with a detailed database containing all of the source indicators. The data and accompanying graphics can be used as input to reports, presentations and other marketing material to assist in the development of a business growth strategy.

Spatial Insight Solutions

This profile has been developed by Spatial Insight Solutions - a professional consultancy specialising in spatial analysis (GIS), geo-demographics, data analytics and custom map design. For more information on this report or to discuss other data related queries please contact the team: e: info@spatialinsight.ie w: www.spatialinsight.ie

Indicators and Catchments

Indicators

The socio-economic catchment profile is based on 8 key themes with a series of indicators representing each theme. All data is based on the latest available Census information (2016).

Each indicator page highlights the key points and provides three key graphics that illustrate the main data for either the hierarchy of geographies (settlement, 30 and 60 minutes catchment) or for the key indicators within the theme.



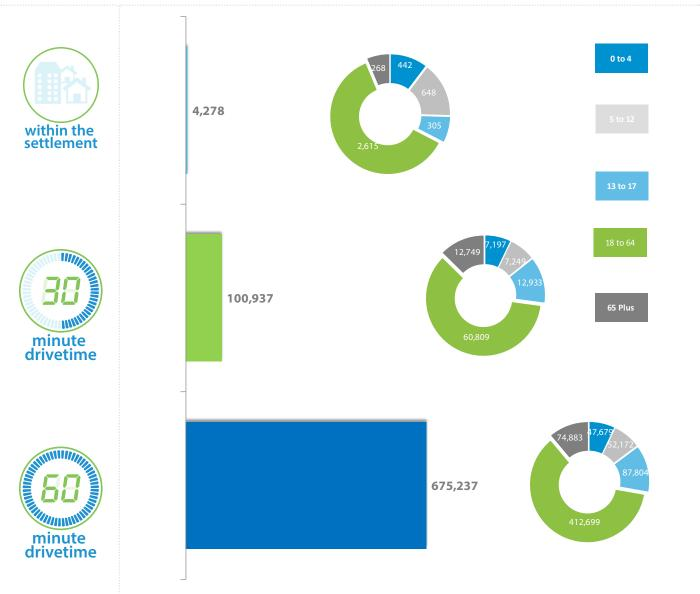
Geography

The socio-economic catchment profile is based on two distinct geographies. Firstly, the official settlement boundary for the town (all Small Areas within the Laois portion of the CSO Carlow Settlement) and secondly, a drive-time isochrone or travel catchment to each settlement. Two isochrones are represented here - a 0-30 minute travel isochrone and a one-hour travel isochrone (see green and blue

areas below). Settlement 0-30 minute drivetime 0-60 minute drivetime

Mapping: Contains Irish Public Sector Data (data.gov.ie) licensed under a Creative Commons Attribution 4.0 International (CCBY 4.0) license







Social Classification (1 highest, 6 lowest)



Within a one-hour drivetime a total of 43,253 (6.4%) are classed as within the Social Class 1 grouping. Within a 30 minute drivetime this figure is 6,047 (6%) and 215 (5%) within the Settlement.



ithin a one-hour drivetime a total of 179,934 (26.6%) are classed as with the Social Class 2 grouping. Within a 30 minute drivetime this figure is 25,209 (25%) and 1,045 (24.4%) within the Settlement.



Within a one-hour drivetime a total of 27,841 (4.1%) are classed as within the Social Class 6 grouping. Within a 30 minute drivetime this figure is 4,668 (4.6%) and 150 (3.5%) within the Settlement.















Demography

Non-native Language Speakers (not English or Irish)



94,367

Within a 60 minute drivetime a population of 94,367 are non-native language speakers. This can be broken down into Polish 25,366 (26.9% French 6.907 (7.3%). Lithuanian 5.559 (5.9%) and Other 56.535 (59.9%)



10,679

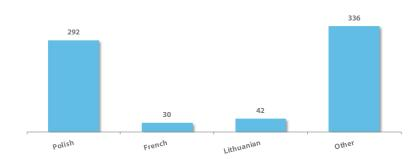
Within a 30 minute drivetime a population of 10,679 are non-native language speakers. This can be broken down into Polish 3,536 (33.1% French 914 (8.6%), Lithuanian 419 (3.9%) and Other 5,810 (54.4%).



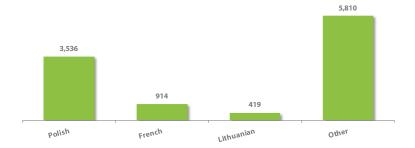
700

Within the Settlement a population of 700 are non-native language speakers. This can be broken down into Polish 292 (41,7%), French 03 (4.3%), Lithuanian 042 (6%) and Other 336 (48%).

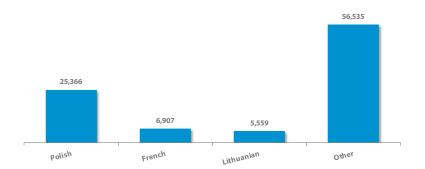
















Within a one-hour drivetime a total of 17,224 (9.7%) Families are classed as Empty Nesters. This figure is 2,722 (10.2%) within a 30 minute drive and 065 (5.7%) within the settlement.



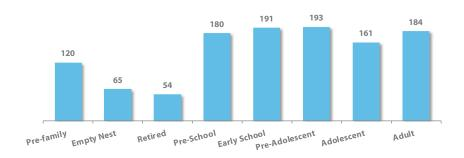
18,777 Pre-school

Within a one-hour drivetime a total of 18,777 (10.6%) Families are classed as Pre-School. This figure is 2,560 (9.6%) within a 30 minute drive and 180 (15.7%) within the settlement.

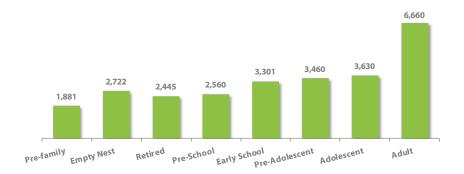


14,316 Pre-family Within a one-hour drivetime a total of 14,316 (8.1%) Families are classed as Pre-Family. This figure is 1,881 (7.1%) within a 30 minute drive and 120 (10.5%) within the settlement.

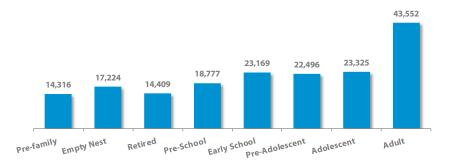














2,109 PhDs

Within a one hour drivetime from the settlement there are 2,109 graduates with a PhD. 290 reside within a half hour drive from the settlement



100,708 3rd Level

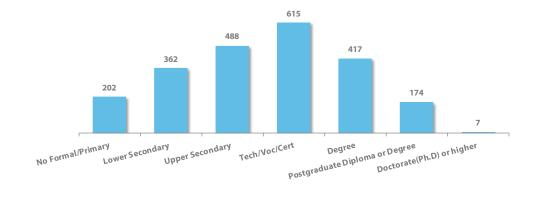
There are 100,708 graduates with a Third Level Degree esiding within a one hour drive from the settlement. 29.2% have a PostGrad and 2.1% have a PhD



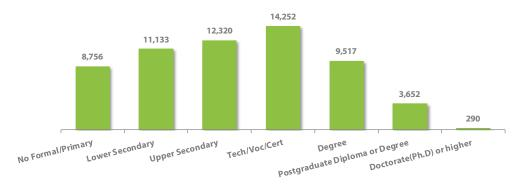
90,735 Trades

Graiguecullen has a high number of people with Apprenticeships, Technical and Vocational qualifications residing withn a one hour drive from the settlement.

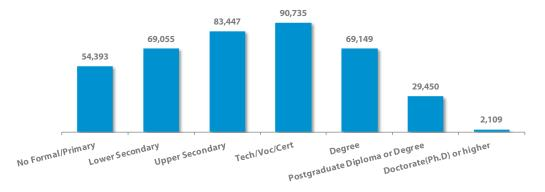














Within a one hour drivetime there are a total of 54,791 (12.9%) people wit a 3rd level qualification in Social Science, Business & Law. This figure is 7,269 (11.3%) within 30 minutes and 312 (12.7%) within the settlement.



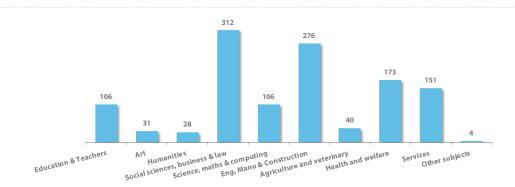
Within a one hour drivetime there are a total of 16,448 (3.9%) people with a 3rd level qualification in Science, Maths and Computing. This figure is 1,986 (3.1%) within 30 minutes and 106 (4.3%) within the settlement.



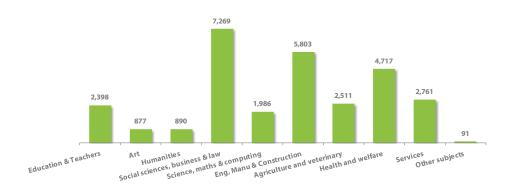
38,464
Engineering &

Within a one hour drivetime there are a total of 38,464 (9%) people with a 3rd level qualification in Engineering, Manu & Cons. This figure is 5,803 (9%) within 30 minutes and 276 (11.2%) within the settlement.

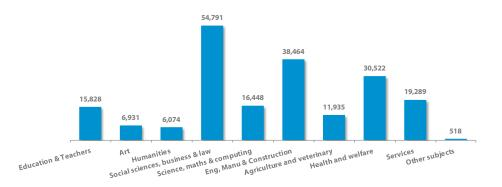














2,060

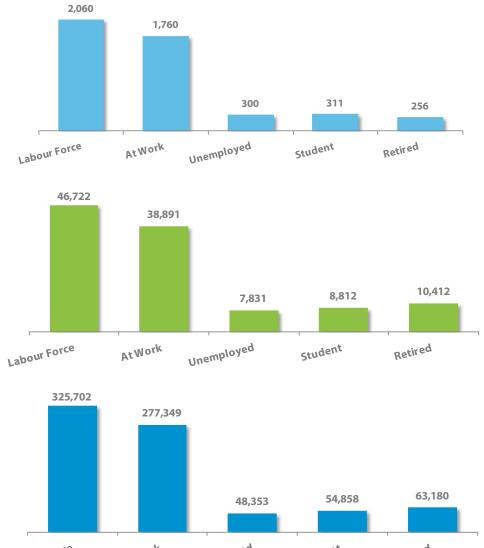














Industry & Occupations Industry of Employment





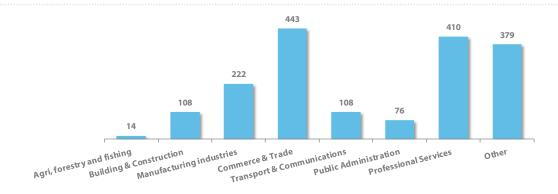
Professional Services



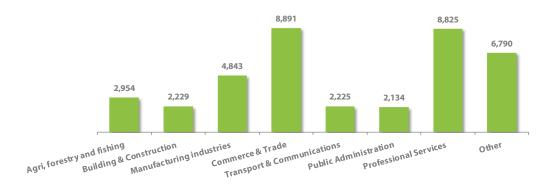
31,519 Manufacturing

19 (11.4%) are employed in 'Manufacturing'. This figure is 4,843 (12.5%) and 222 (12.6%) within the settlement.

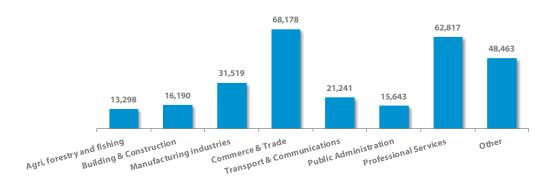














Industry & Occupations Type of Occupation



A total of 23,299 (7.3%) persons classed as 'Managers, Directors nd Senior Officials' are residing within a one hour drivetime, 3,071 (6.7%) within 30 minutes and 141 (6.9%) within the Settlement.



A total of 44,893 (14%) persons classed as 'Professionals' are residing within a one hour drivetime, 5,867 (12.8%) within 30 minutes and 255 (12.6%) within the Settlement.

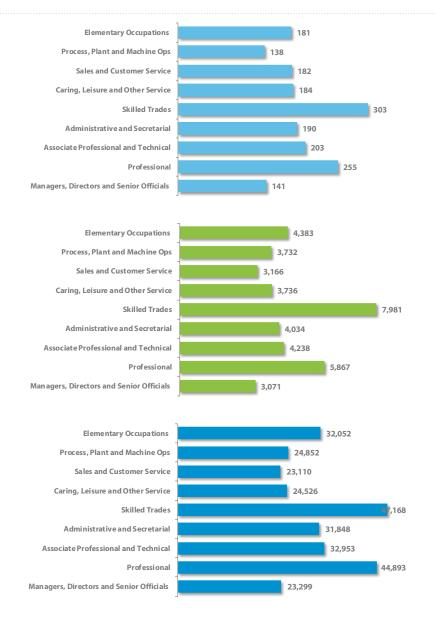


A total of 32,953 (10.3%) persons classed as 'Associate Professonal and Technical' are residing within a one hour drivetime, 4,238 (9.2%) within 30 minutes and 203 (10%) within the Settlement.













1,424



35,967

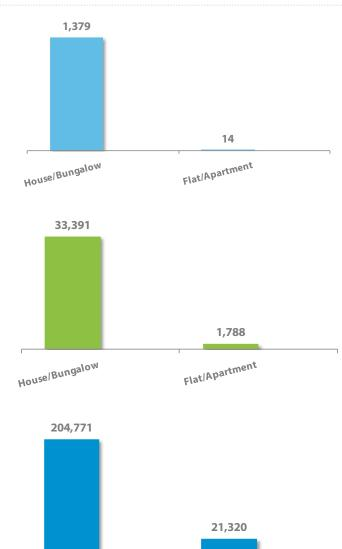


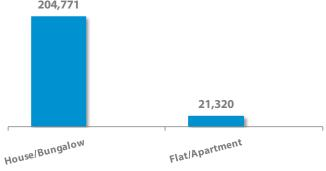
230,395















There are 858 (60.3%) Owner Occupied (OO) households within the Settlement, a total of 25,018 (69.8%) within a 30 minute drivetime ar 155,378 (67.7%) within a one hour drivetime.



There are 316 (22.2%) Private Rented (PR) households within the ettlement, a total of 5,042 (14.1%) within a 30 minute drivetime and 37,625 (16.4%) within a one hour drivetime.

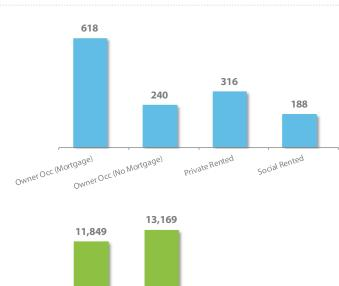


There are 188 (13.2%) Social Rented (SR) households within the Settlement, a total of 4,007 (11.2%) within a 30 minute drivetime and 26,889 (11.7%) within a one hour drivetime.

















Post 2011

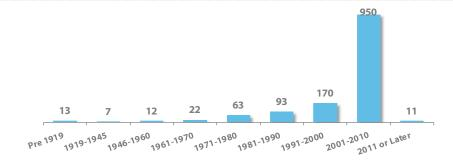


71,609 Post 2001

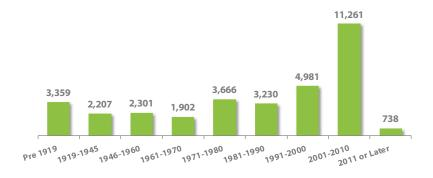


143,988 Pre 2001

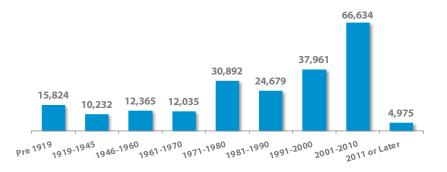














Housing Type of Central Heating



89,970 Oil

ithin a one hour drivetime a total of 89,970 (39,2%) households use Oil as tr main fuel for central heating. This figure is 19,000 (53%) within a 30 minute drive time and 224 (15,7%) within the Settlement.



86,688 Natural Gas

fithin a one hour drivetime a total of 86,688 (37.8%) households use Natura Sas as the main fuel for central heating. This figure is 8,896 (24.8%) within a 30 minute drive time and 1,093 (76.8%) within the Settlement.

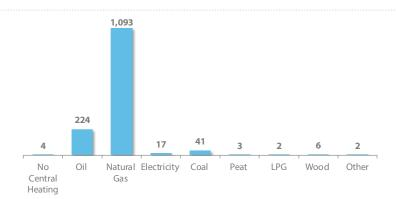


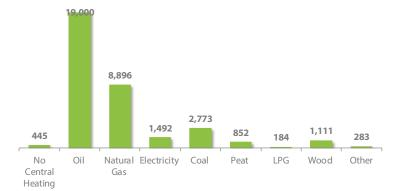
Vithin a one hour drivetime a total of 15,211 (6.6%) households use Electricity as the main fuel for central heating. This figure is 1,492 (4.2%) within a 30 minute drive time and 017 (1.2%) within the Settlement.

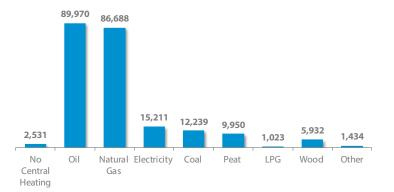


















Within a one hour drivetime a total of 14,031 (6.1%) households are connected to Group Schemes. This figure is 2,432 (6.8%) within 30



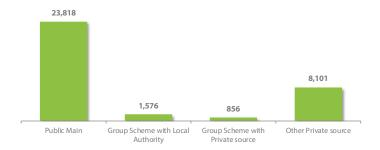
33,076 Well

n a one hour drivetime a total of 33,076 (14.4%) households are cted to another private source (Well). This figure is 8,101 (22.6%) within 30 minutes and 026 (1.8%) within the Settlement.

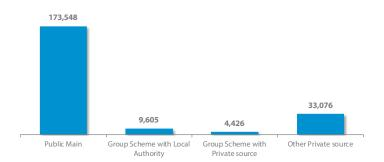
















Vithin a one hour drivetime a total of 156,100 (68%) households are connected to a Public Scheme. This figure is 20,770 (58%) within 30 minutes and 1,273 (89.4%) within the Settlement.



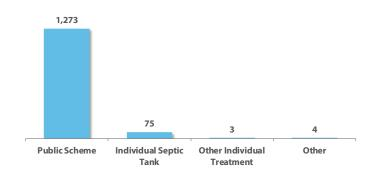
Within a one hour drivetime a total of 54,930 (23.9%) households have individual Septic Tanks This figure is 11,791 (32.9%) within 30 minutes and 075 (5.3%) within the Settlement.



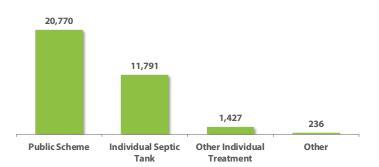
7,213 Other

Within a one hour drivetime a total of 7,213 (3.1%) households are onnected to another individual treatment system. This figure is 1,427 (4%) within 30 minutes and 003 (0.2%) within the Settlement.

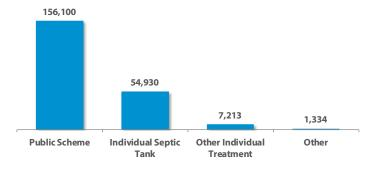














2,188



44,203

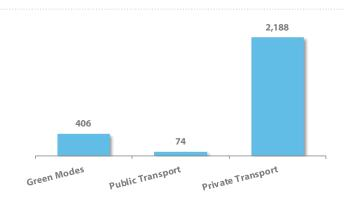


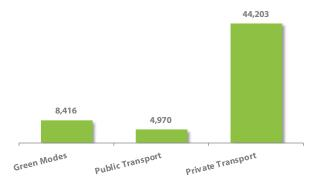
284,138

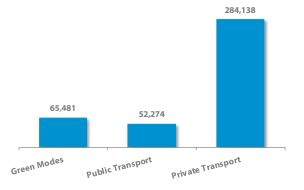














Within a one hour drivetime a total of 29,207 (12.7%) of households do not have a car. This figure is 4,286 (12%) within a 30 minute drivetime and 135 (9.5%) within the settlement.



Within a one hour drivetime a total of 94,467 (41.1%) of households have access to one car. This figure is 14,970 (41.8%) within a 30 minute drivetime and 690 (48.5%) within the settlement.

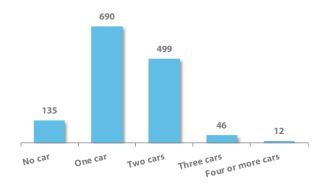


Within a one hour drivetime a total of 99,859 (43.5%) of households we access to two cars or more. This figure is 15,554 (43.4%) within a 30 minute drivetime and 557 (39.1%) within the settlement.

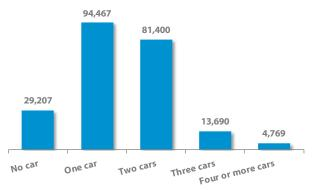
















Vithin a one hour drivetime a total of 164,494 (71.6%) of households we broadband access. This figure is 23,180 (64.7%) within a 30 minute drivetime and 1,105 (77.6%) within the settlement.



Within a one hour drivetime a total of 18,211 (7.9%) of households have access to non-broadband internet. This figure is 3,680 (10.3%) within a 30 minute drivetime and 078 (5.5%) within the settlement.



thin a one hour drivetime a total of 40,473 (17.6%) of households we no internet access. This figure is 7,878 (22%) within a 30 minute drivetime and 184 (12.9%) within the settlement.







